

Flood Risk Management (Scotland) Act 2009

Aberfeldy Flood Protection Study

ABERFELDY COMMUNITY COUNCIL MEETING, ABERFELDY TOWN HALL, ABERFELDY - 7 MAY 2019

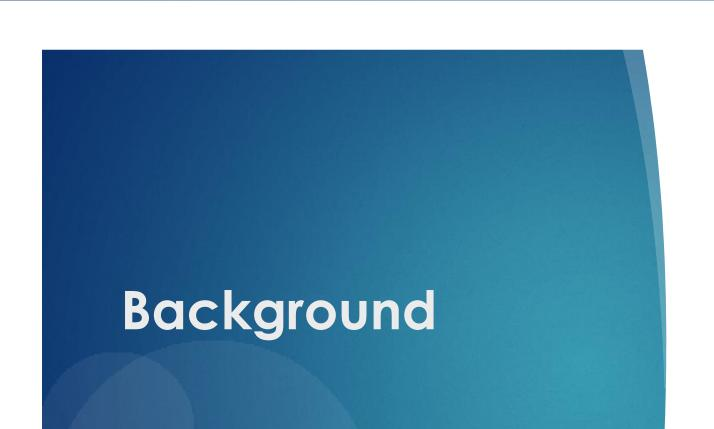
CRAIG MCQUEEN, ENGINEER, HOUSING & ENVIRONMENT

GAVIN BISSETT, TECHNICIAN, HOUSING & ENVIRONMENT



Content

- Background
- Flood Protection Study Process
- Community Drop-in Sessions
- Summary

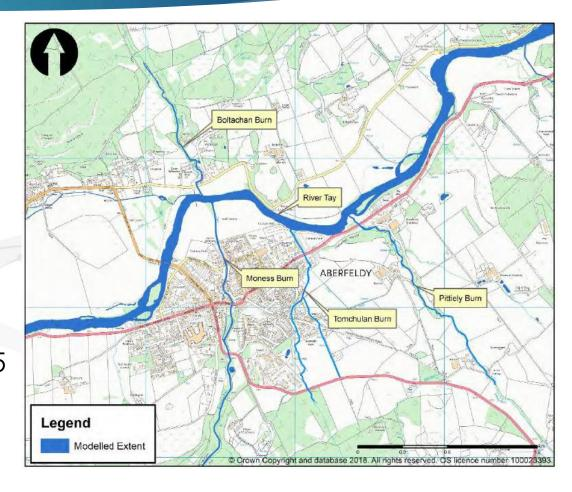






Background – Flood Risk in Aberfeldy

- River Tay Catchment
- Flood risk from:
 - River Tay
 - Moness Burn
 - Smaller watercourses and surface water
- History of Flooding:—
 - Jan '93, Aug '04, Jan '05, Dec '06, Dec '15





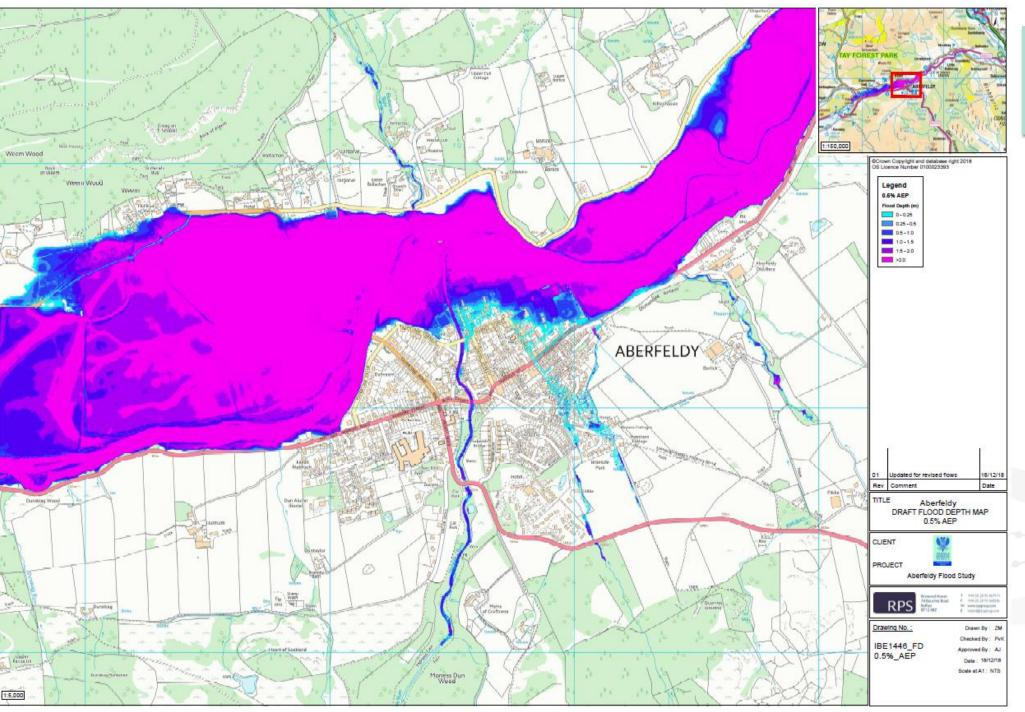
Background – Previous Flooding

December 2006











Background - Flood Risk Management (Scotland) Act 2009



- Tay FRM Strategy & Local FRM Plan
 - www.pkc.gov.uk/frmplans
- Sets out actions over a 6 year period (2016-2021)
- Potentially Vulnerable Area (PVA) 08/03 (Aberfeldy and Pitlochry)
- National priority list of flood studies (No 41 of 168)
 - 2nd highest priority study for PKC
- Key action in Tay Local FRM Plan
- Revenue funded

Flood Risk Management (Scotland) Act 2009:

Local Flood Risk Management Plan Tay Local Plan District



Published by: Perth & Kinross Council 22 June 2016



Background - Tay Local FRM Plan

Both the Tay FRM Strategy and Local FRM Plan include actions for public bodies and land and property owners to manage flood risk in Aberfeldy:

- Flood protection study
- Maintain flood protection scheme (Weem by Aberfeldy)
- Strategic flood mapping and modelling (SEPA and Scottish Water)
- Maintain flood warning
- Flood forecasting (SEPA);
- Community flood action/resilience groups
- Continued/...



Background – Tay Local FRM Plan

- Awareness Raising
- Self Help Measures
- Maintenance (clearance and repair works)
- Emergency Plans/Response
- Managing flood risk through the application of development planning policies

The Council will continue to act in accordance with the published Tay FRM Strategy and Local FRM Plan.

Available at: https://www.pkc.gov.uk/frmplans



Background – Tay Interim Report

- Tay FRM Strategy published by SEPA on 22 December 2015
- Tay Local FRM Plan published by Perth & Kinross Council on 22 June 2016
- SEPA and responsible authorities have been focussed on delivery of actions
- ▶ Tay Interim Report published by Perth & Kinross Council on 1 March 2019
 - Strategy, Plan and Interim Report are available to view at https://www.pkc.gov.uk/frmplans



Flood Protection Study Process



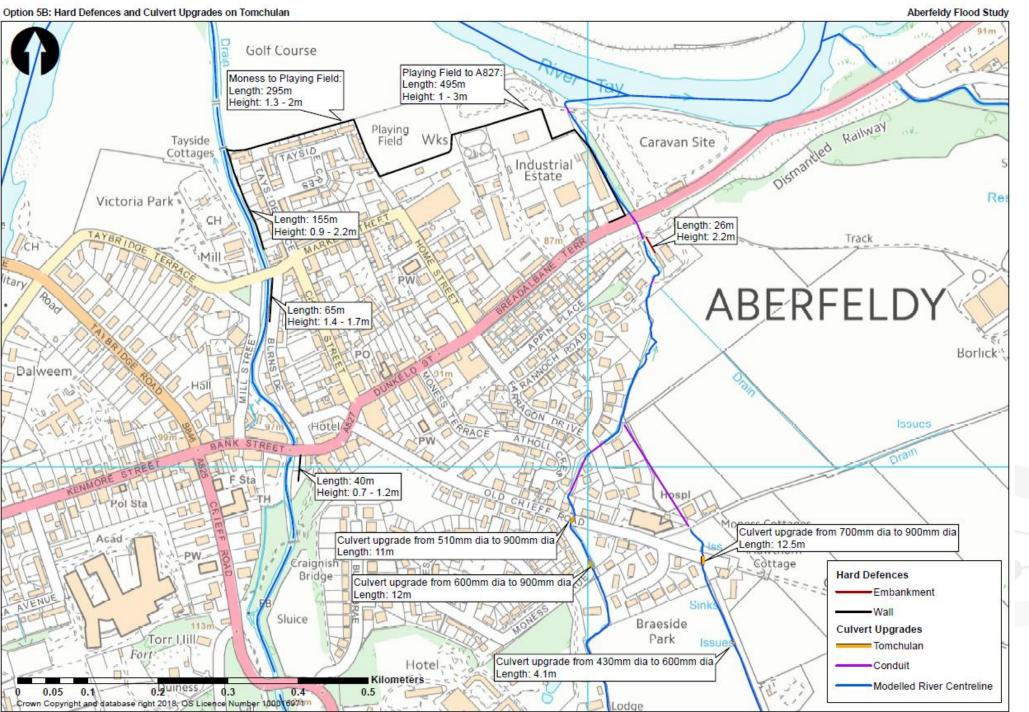
Flood Protection Study

- This is an initial feasibility study
- Aim is to identify viable options for the future management of flood risk in Aberfeldy.
- Recommendations of the study will include a range of actions, including a preferred option for a flood scheme.
- No plans for any works upon completion of study any preferred flood scheme would be subject to inclusion in the next FRM Plan, further investigations, development and public consultation before any firm proposals are put in place.
- This is the first step in a long process to construct a flood scheme.



Flood Protection Study - Process

- Develop understanding of catchment and flooding mechanisms
 - Data gathering and appraisal of this information Historic flood records, local info (community questionnaire), surveys (topographic, environmental and catchment walkovers)
 - Hydrological analysis of target catchments
- Flood modelling and Mapping
 - Development of hydraulic model and production of flood maps to identify flood risk areas
- Develop and Appraise Options
 - Flood damage assessment
 - Long- and short-listing of actions to produce flood risk management options,
 - Appraisal of options (economic, social and environmental)
- Recommendations for future flood risk management
 - Preferred option for flood scheme and other recommendations
 - Note that these are then subject to further investigation, development and funding





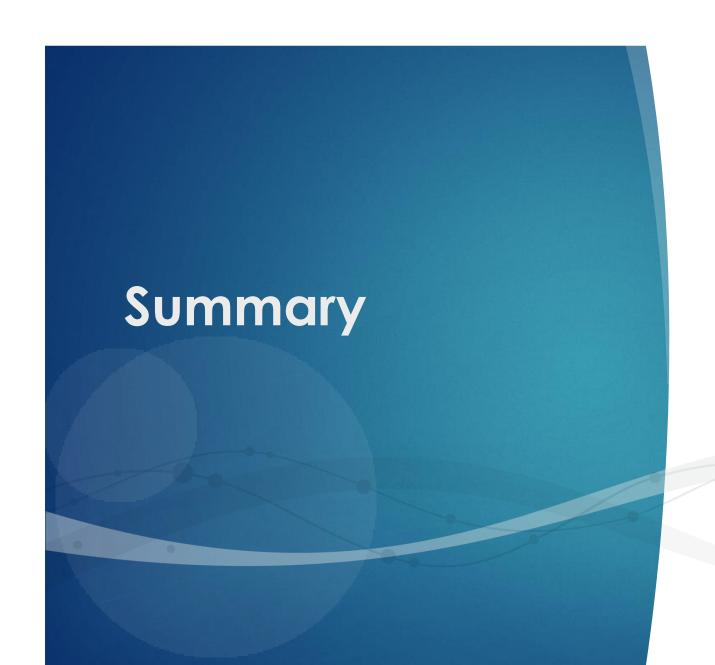


Community Drop-in Sessions



Community Drop In Session Details

- Community Drop In Sessions: 2 8pm on 20 June & 25 June 2019 Aberfeldy Town Hall
- Advertised by letter drop, The Breadalbane Quair, PKC website & social media
- Council Officers, RPS Consulting Engineers, SEPA & Scottish Flood Forum present
- Comment Forms to allow community to record their views
- Q & A document will be circulated following sessions







Summary

- Background to the Aberfeldy flood protection study key drivers
- Flood protection scheme process
- Preferred flood scheme option
- Community drop-in sessions
- Key point: This is the first stage of a long process, should a viable flood scheme be identified.



Thank You

Web: www.pkc.gov.uk/flooding

E-mail: gabissett@pkc.gov.uk

Questions?

